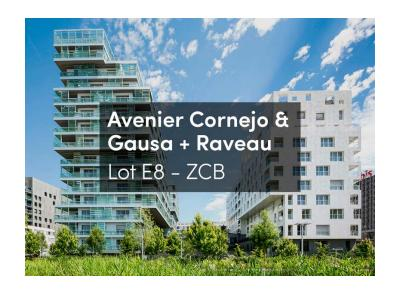
#### urbanNext Lexicon



#### LOT E8 ZAC CLICHY-BATIGNOLLES: LANDSCAPE OF CONNECTION

Posted on November 12, 2019 by martabuges



Categories: Avenier Cornejo architects, Gausa + Raveau, Good Vibrations, High Density, Project, Territory and mobility, Urban Paradigms

Tags: Architecture, Built landscape, Collective housing, Design strategies, France, Multiscale approach, Node, Paris, Project, Street network, Territorial Approach, Urban environment, Urban infrastructure, Volume

### urbanNext Lexicon

#### **Jumps of Scale to Understand the Place**

The site is integrated into the multi-urban network of Paris, the Grande Couronne and major green spaces and infrastructure networks. The ZAC Clichy-Batignolles is perceived as a new landscape of connection, a wide-open urban door along the major arteries towards the historic city.

The site becomes an important urban platform, a node of interchange inserted into the larger system of Parisian relational spaces. It plays the role of transition between different scales, whether territorial, urban, environmental, social, cultural, and infrastructural. The ZAC thus acts as a mechanism for resonance and multi-district transfer.

### urbanNext Lexicon



The ZAC Clichy-Batignolles and the Martin Luther King Park are situated in a large relational space, an interface of connection lines and urban relationships: power lines, flow lines, lines of connection and interaction.

Echoing the adjacent buildings, the project is integrated with a coherent and consistent elegance.

Lot E8 ZAC Clichy-Batignolles: Landscape of Connection https://urbannext.net/lot-e8-zac-clichy-batignolles-1/

Lot E8 ZAC Clichy-Batignolles: Landscape of Connection https://urbannext.net/lot-e8-zac-clichy-batignolles-1/

#### urbanNext Lexicon



#### A Through-Block

One of the fundamental characteristics of the project is the creation of an almost complete opening in the block, perpendicular to Martin Luther King Park. This opening acts as a true extension of the park, prolonging it into the heart of the block and bringing it out to the street and beyond, as far as the Eg lot.

Thus, nothing obstructs the view from the park to the lot and vice versa. The school complex and other residences also benefit from the relatively clear views over the park.


Furthermore, greater transparency has been sought at the ground level of the project, completing

# urbanNext Lexicon

the idea of a maximal link from the park to the street.



## urbanNext Lexicon




#### **Seeking Out Compactness and Views**

More importantly, this opening also represents the integration of an environmental strategy. This provision implicates creating thicker buildings, as opposed to the hypothesis of a U-shaped layout. The buildings thus created will be denser and more compact, significantly reducing energy loss.

# urbanNext Lexicon


Moreover, due to this configuration, no accommodation will have a single orientation street side. They will therefore benefit from openings overlooking the park and the sunny climate.



Lot E8 ZAC Clichy-Batignolles: Landscape of Connection https://urbannext.net/lot-e8-zac-clichy-batignolles-1/

Lot E8 ZAC Clichy-Batignolles: Landscape of Connection https://urbannext.net/lot-e8-zac-clichy-batignolles-1/

Lot E8 ZAC Clichy-Batignolles: Landscape of Connection https://urbannext.net/lot-e8-zac-clichy-batignolles-1/




#### **Moving Masses**

The two buildings comprising the residences are broken down into volumes of different heights, the tallest building's height being 50 meters. These newly created blocks are superimposed and offset from each other.

The objective is to create dynamic movement over static volumes, a rhythm rather than fixed objects. These movements and rhythms associated with the already rich architecture of the immediate context help to create new "sounds of the city". Furthermore, these offsets allow for more outdoor space and for the optimization of the city planning rules, particularly with respect to views.

# urbanNext Lexicon


The architectural strategy of this project is the result of a thorough reflection to avoid an IGH (high-rise building) classification for the building.



Lot E8 ZAC Clichy-Batignolles: Landscape of Connection https://urbannext.net/lot-e8-zac-clichy-batignolles-1/



Lot E8 ZAC Clichy-Batignolles: Landscape of Connection https://urbannext.net/lot-e8-zac-clichy-batignolles-1/



#### **Excerpt from:**



Buy it at actar.com

Lot E8 ZAC Clichy-Batignolles: Landscape of Connection https://urbannext.net/lot-e8-zac-clichy-batignolles-1/